

Maps. ⊌ Crown copyright and database right zo ro. Air rights reserved. Ordinance Survey Licence number 1000z07os. ⊌ Getmapping

The Clackmannanshire Housing Land Audit - 2015/2016

The annual housing land audit for Clackmannanshire is a mid-year audit. Data for period starting 1st July and ending 30th June.

- Purpose of the housing land audit Every local authority must provide an up-to-date account on the availability of land for housing. Housing is a key development and contributes towards sustainable economic growth in Clackmannanshire. The audit sets out the housing land supply position, giving a clear indication of any land that can be developed during the first 5 years i.e. the "effective land supply" and with an indication to the longer term. The entire land supply is referred to as the "established supply".

 The audit should enable assessment on whether progress is being made to meeting the projected overall housing requirement, the established land supply, in accord with our Local Development Plan. Regular monitoring of the delivery of new build housing, and the type of housing need and demand it addresses, is a foundation to any housing strategy and related local development plan. The Council as planning authority whilst seeking to secure that we are planning for a generous supply of land for housing must also monitor the nature of activity rates and delivery in housing within the housing market.
- **2** The Development Plan The Clackmannanshire Local Development Plan was adopted on the 19th August 2015. This audit relates to the sites included in the Plan as well as any sites with planning permission or with other known commitment. The Audit is without any prejudice to any planning decision to be made for any site which shall be decided on its own planning merits.
- Scottish Planning Policy states that a housing land audit must contain relevant information about the 'established' and 'effective' housing land supply, allowing for monitoring that determines whether the housing land requirement is being met. The rates in new build are collected and compiled from the quarterly returns in NB2 Forms, Q3,Q4 in 2014 and Q1 in 2015 that are submitted to the Government's Built Directorate when completed by the Council's Building Standards, and then with data from site agents and site visits for the data in the last quarter i.e. Q2 2015. The starting point each year is (1) the inclusion of land allocated for residential development in the development plan (2) all land with planning permission for residential development of 4 or more homes or over 1 hectare in land extent, including the remaining capacity of sites under construction. Sourced from planning applications data in Uniform/IDOX and Development Services Weekly Bulletins (3) other land with agreed residential potential, such as land identified for housing in our Strategic Housing Investment Plan (SHIP), and other housing delivery plans or assessed as appropriate for housing following any other relevant study. The audit includes a range of site variables that include: a unique site reference, site area, site capacity, site ownership, the planning status of the site, completions, whether the site is greenfield or brownfield land, whether it is a windfall site, and the tenure of housing to be provided.

As a first step a DRAFT COPY of this Summary Report with a covering letter of request was sent to all relevant house builders, Registered Social Landlords (RSL), landowners and any other known developers asking them to confirm their intended timelines for delivery on their site. Estimates are entered into the audit when there is no reply. The audit below comprises a site summary for the whole of Clackmannanshire by settlement, housing tenure with intended programming in construction; a site summary for each settlement; a Schedule of Sites containing the attributes or variables mentioned above and with a map for each site.

- **More affordable homes** the Housing Needs and Demand Assessment (HNDA) published by the Council indicates the nature and characteristics of housing need including for affordable homes across the entire county. Clackmannanshire has at this juncture a significant need for more affordable homes. The Clackmannanshire Local Development Plan indicates the sites where a proportion of affordable homes must be delivered on-site or where alternatively some other form of delivery of affordable homes might be acceptable in accord with planning policy and as an integral part of the development. The Schedule of Sites in the Local Development Plan contains 'development guidelines' for prospective developers and the new development plan encourages that collaborative approaches are deployed by all sectors in accord with Supplementary Guidance 5 Affordable Homes: to help deliver new homes. Development Services works closely with Housing Services on a continuous basis and in also working closely with the development industry seeks to ensure that an informed and agreed context can secure the effective planning and programming for housing.
- The 2015 Audit The Audit contains data for each site, as mentioned above. Following response from the developers the Council consulted with Homes for Scotland, Scottish Water, Scottish Environment Protection Agency, Historic Environment Scotland, Transport Scotland, Scottish Natural Heritage, and Clackmannanshire Council Housing Services before seeking agreement with them on a finalised Audit.

Summary of results The table below provides anticipated programming on the number of homes to be built on land currently available in Clackmannanshire across all tenures:

Tenure	Total Built	Under Construction	2015/16	2016/17	2017/18	2018/19	2019/20	2020/21	2021-2022	2022/25	2025/35	Total
Housing Association	28	46	51	41	40	0	28	43	0	0	0	194
Local Authority Private developer	0 370	0 68	0 184	0 182	0 271	8 312	8 331	29 443	19 454	0 1020	0 1946	64 5130
Unknown tenure	0	0	0	0	0	0	0	0	0	0	0	0
Total	398	114	235	223	311	320	383	515	473	1020	1946	5404

The figures above show an "established" housing land supply of **5404 homes** that may be developed during the term of the Adopted Clackmannanshire Local Development Plan. It indicates that there is a generous amount of land available to secure the level of new build required during its earlier period with an effective land supply (to 2020) of **1472 new build**, with programming for years 6 and 7 given; then with an indication to 2025 and then beyond that to year 20. Calculation of the current 5 year supply is as follows: Projected total strategic requirement from the Local Development Plan of 3240/10 = 324 homes per year. This audit shows an 'effective supply' = 1472/5 (average of 294 new homes per year in first 5 yrs). This Audit indicates a rate across the entire LDP period of 5404/20 = 270 new homes per year 2015 to 2035.

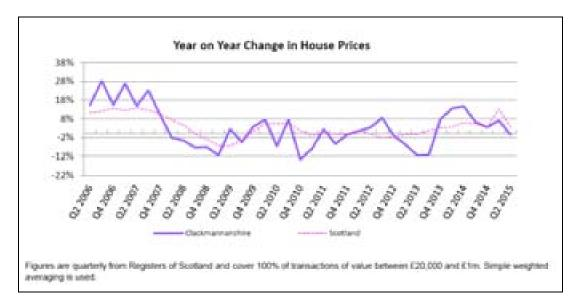
Page 4 of 78

- **7 Future progress** This audit occurs at a time when the Local Development Plan is newly adopted. The Plan shall be reviewed in accord with national planning guidance and progress will be documented in the Council's annual Development Plan Scheme to be published in our web site www.clacksweb.org.uk Since new build rates have reduced significantly over recent years the Council is seeking to promote development in the right places and close working between Housing, Planning, and key stakeholders is essential for the delivery necessary to help meet our housing needs.
- **8 If you need more information** For more information please contact Development Quality (Development Planning), Kilncraigs, Greenside Street, Alloa 01259 452613 (Monday-Wednesday) or email: devplan@clacks.gov.uk

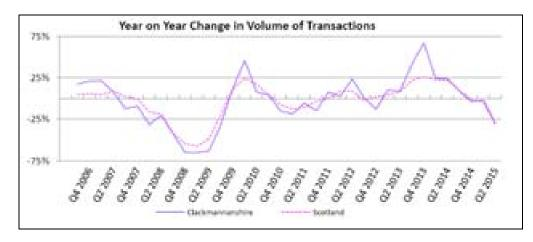
Actual completions July 2014 - June 2015 and small sites data

•	Jul2014-Sept2014 Q3	Oct2014-Dec2014 Q4	Jan2015-Mar2015 Q1	Apr2015-Jul2015 Q2	Total from small sites with planning permission 2014 - 2015
All sectors new build completions (Source: CHMA)	43	26	31	tbc	(Source: Service Weekly Bulletins)
Private new build small sites (NB2 data for 3 or less units)	0	0	2	tbc	

A brief impression and valuable information on the housing market characteristics in the wider scene, covering new build rates, house sales and prices, housing finance, risk, and tenure can be viewed in the Scottish Housing Market Review Quarterly Reports on the following path: http://www.gov.scot/Resource/0048/00486162.pdf



- There were 153 transactions in Clackmannanshire in Q2 2015. This is 2.5% lower than the previous quarter and 30.1% lower than a year ago.
- The average house price in Clackmannanshire is 0.6% lower than a year ago at around £132,709. This compares to a Scottish average house price of £167,765 for Q2 2015.



The above is a copy extract from Scottish Government's Local Authority Housing Bulletin, September 2015.

Maps: © Crown copyright and database right 2015. All rights reserved. Ordnance Survey Licence number 100020783. © Getmapping

Tenure	Site ID	LDP	Address1	Address 2	Site area	Built	U/C	2015-2016	2016-2017	2017-2018	2018-2019	2019-2020	2020-2021	2021-2022	2022-2025	2025-2035	TOTAL
Housing A	ssociation				(hectares)												
	221	H09	Elm Grove	Allea	1.35	0	.0	0	0	0	0	28	20	0	0	0	48
Local auth	ority																
	246	H10	Central Parkland	Allea	1.02	0	0	0	0	0	0	0	19	19	0	0	38
Private																	
	259	H07	Earlsfield South	Allea	4.24	0	0	0	0	0	20	20	20	16	20	0	96
	118	H02	Ashley Terrace	Alloa	0.63	14	- 8	8	0	0	0	0	-0	0	0	0	- 0
	91	H06	Alloa Park Phase 5	Alloa		96	0	0	0	0	0	0	- 0	0	0	0	0
	219	H05	Alloa SE 7	Alloa	5.15	56	10	26	25	25	0	0	0	0	0	0	76
	261	M01	Alloa Coop	Allea	0.7	0	0	20	19	00	0	0	. 0	-0	0	0	39
	250	H32	Lomshill fin steading	Alloa	1.15	0	0	0	0	0	0	0	20	0	0	0	20
	260	H08	Earlsfield west	Alloa	1.9	0	0	0	0	0	0	20	20	20	0	0	60
	247	H12	Claremont	Alloa	0.59	99	7	7	0	0	0	0	0	-0	0	0	7
	245	H15	Former FV College	Allea	5.42	0	- 0	0	0	24	24	24	24	24	30	0	150
	224	M02	The Shore	Alloa	16	0	24	12	26	32	32	32	30	0	0	0	184
	261		4-8 Glasshouse Lean	Allea	0.1	- 6	0	0	0	0	0	0	0	0	0	0	0
		HOs	Sunnyside	Allea	75	0	- 0	0	0	0	0	0	60	60	80	0	200
		H03	Carsebridge Road North	Alloa	12	0	0	0	0	0	30	30	30	0	0	0	90
		H04	Carsebridge	Allea	19	0	0	0	0	0	20	20	20	20 _	200	20	300
		H11	St. John's	Alles	0.48	0	0	0	15	0	_0_	0	0	9	0	0	15
		H13	Claremont Primary	Alloa	1.58	0	0	18	11/	0.	0.0	a	May 0	6	0	0	29
		H14	Paton's Bowling Club	Allea	1.58	0	0	0.00	0-	. 0	0	0	100	20	30	0	50
			Hilton Road	Alloa	0.02	0	0	6	0.4	0	0	0		0	0	0	6
Total					147.91	260	49	96	26	81	126	104	<u>#263</u>	179	360	20	1395

ALLOA

BUILT	UNDER CONSTRUCTION	2015/16	2016/17	2017/18	2018/19	2019/20	2020/21	2021/22	2022/25	2025/35	TOTAL
260	49	96	96	81	126	174	263	179	360	20	1395

Site name; Elm Grove

HLA Reference: **221** LDP Reference: H09





SETTLEMENT AREA NAME: ALLOA Gross area to be built: 1.35 (hectares)

Programming 2015 - 2035

Built	Under construction	2015/16	2016/17	2017/18	2018/19	2019/20	2020/21	2021/22	2022/25	2025/35	Total Remaining
0	0	0	0	0	0	28	20	0	0	0	48

Housing tenure: Housing Association ✓ Local authority ☐ Private developer ☐ Affordable homes requirement ✓ Unknown ☐

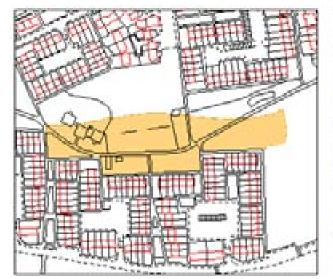
Planning permission:

Reference No.	Date approved	Description	Windfall (Yes√/ No x)	Greenfield - G Brownfield - B
			X	В

Landowner (L) / Developer (D):

Clackmannanshire Council, Development and Regulatory Services, Kilncraigs, Greenside Street, Alloa FK10 1EB (L)

Site name; Central Parkland





SETTLEMENT AREA NAME: **ALLOA** Gross

Gross area to be built: **0.95** (hectares)

HLA Reference: 246

LDP Reference: H10

Programming 2015 - 2035

Built	Under construction	2015/16	2016/17	2017/18	2018/19	2019/20	2020/21	2021/22	2022/25	2025/35	Total Remaining
0	0	0	0	0	0	0	19	19	0	0	38

Housing tenure: Housing Association Local authority Private developer Affordable homes requirement Unknown

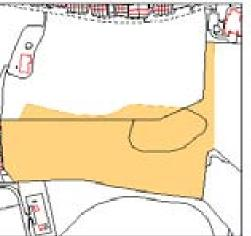
Planning permission:

Reference No.	Date approved	Description	Windfall (Yes√/ No x)	Greenfield - G Brownfield - B
			X	В

Landowner (L) / Developer (D):

Clackmannanshire Council, Development and Regulatory Services, Kilncraigs, Greenside Street, Alloa FK10 1EB (L)

Site name; Earlsfield South





SETTLEMENT AREA NAME: ALLOA

Gross area to be built: **4.24** (hectares)

Programming 2015 - 2035

Built	Under construction	2015/16	2016/17	2017/18	2018/19	2019/20	2020/21	2021/22	2022/25	2025/35	Total Remaining
0	0	0	0	0	20	20	20	16	20	0	96

HLA Reference: **259** LDP Reference: H07

Housing tenure: Housing Association ☐ Local authority ☐ Private developer ✓ Affordable homes requirement ✓ Unknown ☐

Planning permission:

Reference No.	Date approved	Description	Windfall (Yes√/ No x)	Greenfield - G Brownfield - B
			X	G
(12/00168/PAN)	2/8/2012	Notice to make a planning application		

Landowner (L) / Developer (D):

Allan Water Developments 24b Kenilworth Road, Bridge of Allan FK9 4DU **(D)**

Site name; Ashley Terrace



SETTLEMENT AREA NAME: ALLOA

Gross area to be built: **0.63** (hectares)

HLA Reference: **118** LDP Reference: H02

Programming 2015 - 2035

Built	Under construction	2015/16	2016/17	2017/18	2018/19	2019/20	2020/21	2021/22	2022/25	2025/35	Total Remaining
14	8	8	0	0	0	0	0	0	0	0	8

Housing tenure: Housing Association ☐ Local authority ☐ Private developer ✓ Affordable homes requirement ✓ Unknown ☐

Planning permission:


Reference No.	Date approved	Description	Windfall (Yes√/ No x)	Greenfield - G Brownfield - B
13/00286/FULL	4/4/2014	Redevelopment to build 22 houses	X	В

Landowner (L) / Developer (D): Hillfoot Homes, Hillfoot farm, Dollar FK14 7PL (D)

Site name; Alloa SE 7

HLA Reference:219 LDP Reference:H05







COPYRIGHT APPLICATION 12/00148/FULL

SETTLEMENT AREA NAME: ALLOA

Gross area to be built: **5.15** (hectares)

Programming 2015 - 2035

Built	Under construction	2015/16	2016/17	2017/18	2018/19	2019/20	2020/21	2021/22	2022/25	2025/35	Total Remaining
55	10	25	25	25	0	0	0	0	0	0	75

Local authority **Housing tenure:** Housing Association Private developer ✓ Unknown Affordable homes requirement ✓

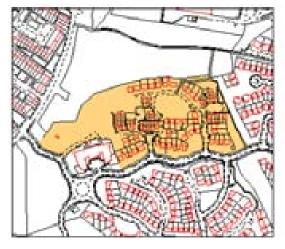
Planning permission:

Reference No.	Date approved	Description	Windfall (Yes√/ No x)	Greenfield - G Brownfield - B
			X	G
11/00064/FULL	9/5/2011	Deletion of Condition 15		
10/00151/FULL	16/8/2010	Amended house types Phase 5		
12/00148/FULL	27/9/2012	Replan of Development to Increase Numbers by 6		

Landowner (L) / Developer (D): Allanwater Developments Ltd. and Taylor Wimpey Per Bracewell Stirling, Architects, Walker Terrace, Tillicoultry FK13 6EF (D) Site name; Alloa Park Phase 4

COMPLETED

HLA Reference: **91** LDP Reference: H06







COPYRIGHT APPLICATION 10/00151/FULL

SETTLEMENT AREA NAME: ALLOA

Gross area to be built: **2.96** (hectares)

Programming 2015 - 2035

Built	Under construction	2015/16	2016/17	2017/18	2018/19	2019/20	2020/21	2021/22	2022/25	2025/35	Total Remaining
91	0	0	0	0	0	0	0	0	0	0	0

Housing tenure: Housing Association ☐ Local authority ☐ Private developer ✓ Affordable homes requirement ☐ Unknown ☐

Planning permission:

Reference No.	Date approved	Description	Windfall (Yes√/ No x)	Greenfield - G Brownfield - B
10/00151/FULL	15/6/2010	Amended details	X	G
09/00305/FULL	2/2/2010	Erection of 62 Bed Care Home		
06/00285/FULL	4/10/2006	Erection of 82 houses etc		

Landowner (L) / Developer (D):

Allanwater Developments Ltd.
Per Bracewell Stirling, Architects
Walker Terrace
Tillicoultry FK13 6EF (D)

Site name; Alloa Coop







HLA Reference: **251** LDP Reference: M01

SETTLEMENT AREA NAME:ALLOA

COPYRIGHT APPLICATION 13/00206/FULL

Gross area to be built: **0.70**(hectares)

Programming 2015 - 2035

Bu	uilt	Under construction	2015/16	2016/17	2017/18	2018/19	2019/20	2020/21	2021/22	2022/25	2025/35	Total Remaining
	0	0	20	19	0	0	0	0	0	0	0	39

Housing tenure: Housing Association Local authority Private developer 🗸 Affordable homes requirement 🗸 Unknown 🗌

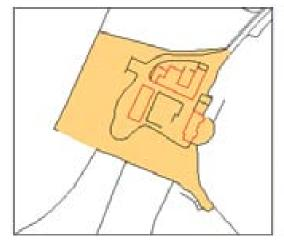
Planning permission:

Reference No.	Date approved	Description	Windfall (Yes√/ No x)	Greenfield - G Brownfield - B
13/00019/FULL	28/3/2013	Changes of use	√	В
13/00206/FULL	13/1/2014	Mixed Use Development Comprising 39 No. Flats And 4 No. (Class 1, 2 And 3) Non- Residential Units With Associated	✓	В

Landowner (L) / Developer (D): Clackmannanshire Council (L)

Site name; Lornshill farm steading

HLA Reference: **250** LDP Reference: H31







SETTLEMENT AREA NAME:ALLOA

Gross area to be built: 1.15(hectares)

Programming 2015 - 2035

. 109.4											
Built	Under	2015/16	2016/17	2017/18	2018/19	2019/20	2020/21	2021/22	2022/25	2025/35	Total
	construction										Remaining
0	0	0	0	0	0	0	20	0	0	0	20

Housing tenure: Housing Association ☐ Local authority ☐ Private developer ✓ Affordable homes requirement ✓ Unknown ☐

Planning permission:

Reference No.	Date approved	Description	Windfall (Yes√/ No x)	Greenfield - G Brownfield - B
			✓	G
09/00145/LIST	21/12/2009	Redevelopment, extension and sub-division of farmhouseand conversion of steading		
09/00144/FULL	26/11/2009	Changesto form 2 + 4 + 12 new homes		

Landowner / Developer Name: Robert Petrie, Lornshill Alloa FK10 (L)

Site name; Earlsfield West

HLA Reference: **260** LDP Reference: H08





SETTLEMENT AREA NAME: **ALLOA** Gross

Gross area to be built: 1.90(hectares)

Programming 2015 - 2035

1 1 0 g. ca											
Built	Under	2015/16	2016/17	2017/18	2018/19	2019/20	2020/21	2021/22	2022/25	2025/35	Total
	construction										Remaining
0	0	0	0	0	0	20	20	20	0	0	60

Housing tenure: Housing Association ☐ Local authority ☐ Private developer ✓ Affordable homes requirement ✓ Unknown ☐ (Enter ✓)

Planning permission:

Reference No.	Date approved	Description	Windfall (Yes√/ No x)	Greenfield - G Brownfield - B
			X	G
(12/00168/PAN)	2/8/2012	Notice to make a planning application		

Landowner / Developer Name: Allanwater Developments Ltd.,

Per Bracewell Stirling, Architects

Walker Terrace

Tillicoultry FK13 6EF (D) Clackmannanshire Council (L) part only.

Maps: © Crown copyright and database right 2015. All rights reserved. Ordnance Survey Licence number 100020783. © Getmapping

Site name; Claremont

HLA Reference: **247** LDP Reference: H12







Gross area to be built: **4.48** (hectares)

SETTLEMENT AREA NAME: ALLOA

Programming 2015 - 2035

i rogram	1 Togramming 2010 - 2000											
Built	Under construction	2015/16	2016/17	2017/18	2018/19	2019/20	2020/21	2021/22	2022/25	2025/35	Total Remaining	
89	7	7	0	0	0	0	0	0	0	0	7	

Housing tenure: Housing Association ☐ Local authority ☐ Private developer ✓ Affordable homes requirement ☐ Unknown ☐ (Enter ✓)

Planning permission:

Reference No.	Reference No. Date approved		Windfall (Yes√/ No x)	Greenfield - G Brownfield - B
			✓	В
12/00170/FULL	28/09/2012	Erection of 97 No Houses with		

Landowner / Developer Name: Bellway Homes

Hamilton ML3 9QA (D)

Site name; Former FV College





SETTLEMENT AREA NAME: SAUCHIE

Gross area to be built: **5.43** (hectares)

HLA Reference: 245 LDP Reference: H15

Programming 2015 - 2035

 	g _ 0.0										
Built	Under construction	2015/16	2016/17	2017/18	2018/19	2019/20	2020/21	2021/22	2022/25	2025/35	Total Remaining
											Remaining
0	0	0	0	24	24	24	24	24	30	0	150

Housing tenure: Housing Association Local authority Private developer < Affordable homes requirement ✓ Unknown ☐ (Enter ✓)

Planning permission:

Reference No.	Date approved	Description	Windfall (Yes√/ No x)	Greenfield - G Brownfield - B		
			X	В		
11/00219/PPP	19/01/2012	Residential development of land				

Landowner / Developer Name:

Forth Valley College, Clackmannan Campus

Alloa FK10 3 BT

(L)

Site name; The Shore

HLA Reference: **224** LDP Reference: M02







SETTLEMENT AREA NAME:ALLOA

Gross area to be built: 2.58 (hectares)

Programming 2015 - 2035

Built	Under	2015/16	2016/17	2017/18	2018/19	2019/20	2020/21	2021/22	2022/25	2025/35	Total
	construction										Remaining
0	24	12	26	32	32	32	30	0	0	0	164

Housing tenure: Housing Association ☐ Local authority ☐ Private developer ✓ Affordable homes requirement ✓ Unknown ☐

Planning permission:

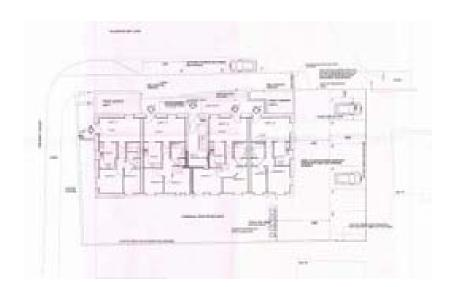
Reference No.	Date approved	Description	Windfall (Yes√/ No x)	Greenfield - G Brownfield - B		
			X	В		

Landowner / Developer Name: Lochay Homes Ltd. 28 Stafford Street, Edinburgh EH3 7BD (L)
Clackmannanshire Council (part only) (L)

Site name; 4-8 Glasshouse Loan

COMPLETED

HLA Reference: **261** LDP Reference:



COPYRIGHT OF CETERIS, APPLICATION 12/00137/FULL SETTLEMENT AREA NAME: ALLOA

Gross area to be built: 0.10 (hectares)

Programming 2015 - 2035

 	9 =0.0										
Built	Under	2015/16	2016/17	2017/18	2018/19	2019/20	2020/21	2021/22	2022/25	2025/35	Total
	construction										Remaining
8	0	0	0	0	0	0	0	0	0	0	0

Housing tenure: Housing Association ☐ Local authority ☐ Private developer ✓ Affordable homes requirement ☐ Unknown ☐

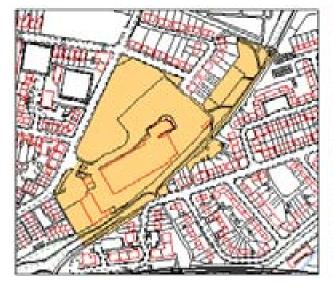
Planning permission:

Reference No.	Date approved	Description	Windfall (Yes√/ No x)	Greenfield - G Brownfield - B
12/00137/FULL	13/8/2012	CONVERSION TO 6 FLATS	X	G
13/00192/FULL	11/11/2013	Alterations and change of use to form 8 flats	X	Conversion

Landowner / Developer Name: CETERIS(Scotland) Ltd, Gean House, Tullibody Road, Alloa (L)

Site name; **Sunnyside**

HLA Reference: LDP Reference: H01







SETTLEMENT AREA NAME: Alloa

Gross area to be built: 5.32(hectares)

Programming 2015 - 2035

Built	Under construction	2015/16	2016/17	2017/18	2018/19	2019/20	2020/21	2021/22	2022/25	2025/35	Total Remaining
0	0	0	0	0	0	0	60	60	80	0	200

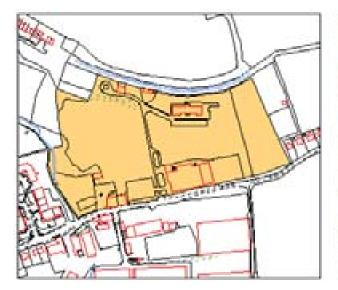
Housing tenure: Housing Association Local authority Private developer 🗹 Affordable homes required 🗸 Unknown 🗌

Planning permission:

Reference No.	Date approved	Description	Windfall (Yes√/ No x)	Greenfield - G Brownfield - B

Landowner / Developer Name: Mulraney Group Ltd. Alloa (L)

Site name; Carsebridge Road North





HLA Reference: LDP Reference: H03

SETTLEMENT AREA NAME: Alloa

Gross area to be built: 7.57 (hectares)

Programming 2015 - 2035

Bu	ilt	Under construction	2015/16	2016/17	2017/18	2018/19	2019/20	2020/21	2021/22	2022/25	2025/35	Total Remaining
	0	0	0	0	10	30	30	20	0	0	0	90

Housing tenure: Housing Association Local authority Private developer ✓ Affordable homes required ✓ Unknown □

Planning permission:

Reference No.	Date approved	Description	Windfall (Yes√/ No x)	Greenfield - G Brownfield - B
			X	G/B

Landowner / Developer Name: Di

Diageo per CVA / James Barr Consultants (D)

Site name; Carsebridge

HLA Reference: LDP Reference: H04







SETTLEMENT AREA NAME: Alloa

Gross area to be built: 17.60(hectares)

Programming 2015 - 2035

Built	Under construction	2015/16	2016/17	2017/18	2018/19	2019/20	2020/21	2021/22	2022/25	2025/35	Total Remaining
0	0	0	0	0	20	20	20	20	200	20	300

Housing tenure: Housing Association Local authority Private developer 🗸 Affordable homes required 🗸 ``````` Unknown 🗌

Planning permission:

Reference No.	Date approved	Description	Windfall (Yes√/ No x)	Greenfield - G Brownfield - B

Landowner / Developer Name: Diageo Ltd. Per CVA / James Barr Consultants (L)

Site name; St. John's



HLA Reference: LDP Reference: H11

SETTLEMENT AREA NAME: Alloa

Gross area to be built: **0.48**(hectares)

Programming 2015 - 2035

Built	Under construction	2015/16	2016/17	2017/18	2018/19	2019/20	2020/21	2021/22	2022/25	2025/35	Total Remaining
0	0	0	15	0	0	0	0	0	0	0	15

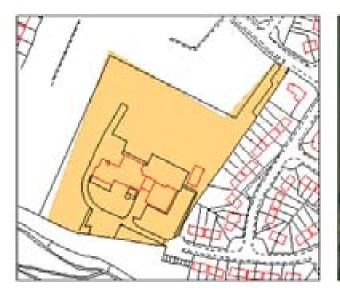
Housing tenure: Housing Association Local authority 🗸 Private developer Local Affordable homes required Local authority

Planning permission:

Reference No.	Date approved	Description	Windfall (Yes√/ No x)	Greenfield - G Brownfield - B

Landowner / Developer Name: Clackmannanshire Council (L)

Site name; Claremont Primary School Site





HLA Reference: LDP Reference: H13

SETTLEMENT AREA NAME: Alloa

Gross area to be built: **1.58**(hectares)

Programming 2015 - 2035

Built	Under construction	2015/16	2016/17	2017/18	2018/19	2019/20	2020/21	2021/22	2022/25	2025/35	Total Remaining
0	0	18	11	0	0	0	0	0	0	0	29

Housing tenure: Housing Association Local authority 🗸 Private developer Local Affordable homes required Local authority

Planning permission:

Reference No.	Date approved	Description	Windfall (Yes√/ No x)	Greenfield - G Brownfield - B
			X	В

Landowner / Developer Name: Clackmannanshire Council (L) Bellway Homes Ltd.

Site name; Paton's Bowling Club





HLA Reference: LDP Reference: H14

SETTLEMENT AREA NAME: Alloa

Gross area to be built: 1.58 (hectares)

Programming 2015 - 2035

Built	Under construction	2015/16	2016/17	2017/18	2018/19	2019/20	2020/21	2021/22	2022/25	2025/35	Total Remaining
0	0	0	0	0	0	0	0	20	30	0	50

Housing tenure: Housing Association ☐ Local authority ☐ Private developer ✓ Affordable homes required ✓ Unknown ☐

Planning permission:

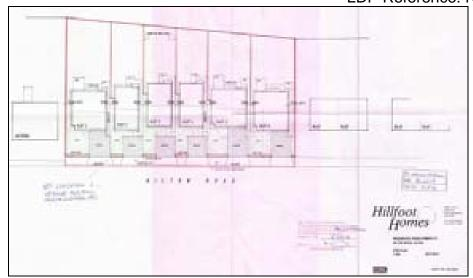
Reference No.	Date approved	Description	Windfall (Yes√/ No x)	Greenfield - G Brownfield - B
			✓	В

Landowner / Developer Name: Patons and Baldwins Recreation and Social Club (L)

Site name; Hilton Road (infill site), Alloa

HLA Reference: LDP Reference: N/A





Copyright Planning Application: 14/00247/FULL

SETTLEMENT AREA NAME: ALLOA Gross area to be built: 0.02 (hectares)

Programming 2015 - 2035

Built	Under construction	2015/16	2016/17	2017/18	2018/19	2019/20	2020/21	2021/22	2022/25	2025/35	Total Remaining
0	0	6	0	0	0	0	0	0	0	0	6

Housing tenure: Housing Association Local authority Private developer Affordable homes required Unknown

Planning permission:

Reference No.	Date approved	Description	Windfall (Yes√/ No x)	Greenfield - G Brownfield - B
14/00247/full	12/1/2015	6 X HOUSES ETC	✓	

Landowner (L) / Developer Name (D):

Hillfoot Homes Ltd., Hillfoot Farm, Dollar

Page 27 of 78

HLA SCHEDULE OF SITES - Alva

Tenure	Site ID		Address1	Address 2	Site area	Owite	UVC	2015-2016	2010-2017	2017-2010	2010-2019	2019-2020	2020-2021	2021-2022	2022-2025	2025-2005	TOTAL
Local Auth	ority																
Private																	
	178	H07	Brook St/Back Rd	Alva	0.29	0	0	0	0	0	0	8	0	0	0	0	8
	179	HOS	Brook St/Beauclerc St.	Alva	1.05	0	0	0	0	8	9	0	0	0	0	0	17
	186	HOS	Berryfield	Alex	4.63	0	0	0	0	0	0	0	25	25	50	0	100
		1440	Queen Street	Alva	0.86	0	0	48	0	0	0	0	0	0	0	0	48
		H40	Alva Viest	Alva	12.61	0	0	0	0	0	0	0	0	50	200	180	430
		1405	Park Street	Alva	1.35	0	0	0	20	20	10	0	0	0	0	0	50
	174	HQ9	Alva Glen Hotel	Alva	0.42	0	0	0	12	0	0	0	6	0	0	0	17
Total					20.91	0	0	48	37	28	19	8	31	75	250	180	670

ALVA

E	BUILT	UNDER CONSTRUCTION	2015/16	2016/17	2017/18	2018/19	2019/20	2020/21	2021/22	2022/25	2025/35	TOTAL
	0	0	48	37	28	19	8	31	75	250	180	670

Site name; Brook St / Back Road







HLA Reference: **178** LDP Reference: H38



SETTLEMENT AREA NAME: ALVA

COPYRIGHT APPLICATION 11/00231/MSC Gross area to be built: **0.29** (hectares)

Programming 2015 - 2035

Built	Under construction	2015/16	2016/17	2017/18	2018/19	2019/20	2020/21	2021/22	2022/25	2025/35	Total Remaining
0	0	0	0	0	0	8	0	0	0	0	8

Housing tenure: Housing Association ☐ Local authority ☐ Private developer ✓ Affordable homes requirement ☐ Unknown ☐

Planning permission:

Reference No.	Date approved	Description	Windfall (Yes√/ No x)	Greenfield - G Brownfield - B
			X	В
11/00231/MSC		Residential Development Of Land Including Demolition Of Former Mill - Proposals For Landscaping, Flood Risk, Drainage, Plot Boundaries, Communal Area and Access Road		

Landowner / Developer Name:

Modelrange Ltd. Edinburgh EH7 4JE **(D)**

Site name; Former Alva Glen Hotel





SETTLEMENT AREA NAME: ALVA

Gross area to be built: **0.12**(hectares)

HLA Reference: 174

LDP Reference: H39

Programming 2015 - 2035

Built	Under construction	2015/16	2016/17	2017/18	2018/19	2019/20	2020/21	2021/22	2022/25	2025/35	Total Remaining
0	0	0	0	17	0	0	6	0	0	0	17

Housing tenure: Housing Association ☐ Local authority ✓ Private developer ☐ Affordable homes requirement ☐ Unknown ☐

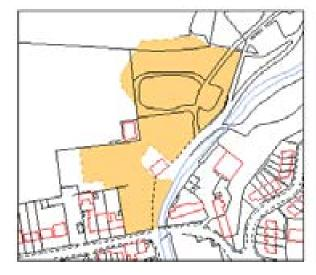
Planning permission:

Reference No.	Date approved	Description	Windfall (Yes√/ No x)	Greenfield - G Brownfield - B
			✓	В

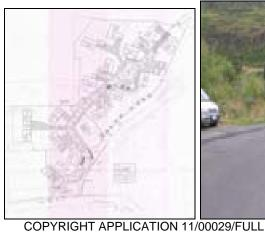
Landowner / Developer Name: Clackmannanshire Council (L)

Site name; Brook St./ Beauclerc St.

HLA Reference: **179** LDP Reference: H37









SETTLEMENT AREA NAME: ALVA

Gross area to be built: 1.13 (hectares)

Programming 2015 - 2035

<u> </u>	<u>g</u>										
Built	Under	2015/16	2016/17	2017/18	2018/19	2019/20	2020/21	2021/22	2022/25	2025/35	Total
	construction										Remaining
0	0	0	0	8	9	0	0	0	0	0	17

Housing tenure: Housing Association ☐ Local authority ☐ Private developer ✓ Affordable homes requirement ✓ Unknown ☐

Planning permission:

Reference No.	Date approved	Description	Windfall (Yes√/ No x)	Greenfield - G Brownfield - B
11/00292/FULL	7/09/2012	Formation of Roads, Footpaths, Drainage Pond, Means Of Enclosure And Landscaping	X	В

Landowner / Developer Name: Modelrange Ltd.

Edinburgh EH7 4JE (D)

Site name; Berryfield

HLA Reference: 186 LDP Reference: H39









SETTLEMENT AREA NAME: ALVA

Gross area to be built: 2.41(hectares)

Programming 2015 - 2035

Built	Under construction	2015/16	2016/17	2017/18	2018/19	2019/20	2020/21	2021/22	2022/25	2025/35	Total Remaining
0	0	0	0	0	0	0	25	25	50	0	100

Housing tenure: Housing Association Local authority Unknown Private developer ✓ Affordable homes requirement ✓

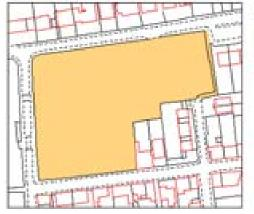
Planning permission:

Reference No.	Date approved	Description	Windfall (Yes√/ No x)	Greenfield - G Brownfield - B
			X	В
08/00098/RES		Development Of Land For Housing (Conditions 2 And 3 of Planning Permission 04/00328/OUT)		

Landowner / Developer Name: Alva Investments Ltd.

Glasgow G2 5SG (D)

Site name; Queen Street / Beauclerc Street







HLA Reference: LDP Reference: H41



SETTLEMENT AREA NAME: ALVA

Gross area to be built: (hectares)

Programming 2015 - 2035

Bui		er truction	2015/16	2016/17	2017/18	2018/19	2019/20	2020/21	2021/22	2022/25	2025/35	Total Remaining
)	0	0	0	18	18	12	0	0	0	0	48

Housing tenure: Housing Association Local authority Private developer ✓ Affordable homes required Unknown □

Planning permission:

Reference No.	Date approved	Description	Windfall (Yes√/ No x)	Greenfield - G Brownfield - B
13/00150/FULL	12/9/2013	Erection of 32 houses and 16 flats with	✓	В

Landowner / Developer Name: Tigh Grian Limited, Summit House, 4-5 Mitchell Street, Edinburgh (D)

Site name; Alva West





HLA Reference: LDP Reference: H42

SETTLEMENT AREA NAME: Alva

Gross area to be built: **34.00** (hectares)

Programming 2015 - 2035

<u>i rogram</u>	1 Togramming 2010 2000												
Built	Under construction	2015/16	2016/17	2017/18	2018/19	2019/20	2020/21	2021/22	2022/25	2025/35	Total Remaining		
0	0	0	0	0	0	0	0	50	200	180	430		

Housing tenure: Housing Association ☐ Local authority ☐ Private developer ✓ Affordable homes required ✓ Unknown ☐

Planning permission:

Reference No.	Date approved	Description	Windfall (Yes√/ No x)	Greenfield - G Brownfield - B

Landowner / Developer Name: Marshall Farms, Balquarn, Alva (L)

Site name; Park Street

HLA Reference: LDP Reference: M05





Site includes former pool and car park area.

SETTLEMENT AREA NAME: Alva

Gross area to be built: **1.35** (hectares)

Programming 2015 - 2035

Built	Under construction	2015/16	2016/17	2017/18	2018/19	2019/20	2020/21	2021/22	2022/25	2025/35	Total Remaining
0	0	0	20	20	10	0	0	0	0	0	50

Housing tenure: Housing Association Local authority 🗸 Private developer Local Affordable homes required Local authority Loc

Planning permission:

Reference No.	Date approved	Description	Windfall (Yes√/ No x)	Greenfield - G Brownfield - B

Landowner / Developer Name: Clackmannanshire Council (L)

HLA SCHEDULE OF SITES - Clackmannan

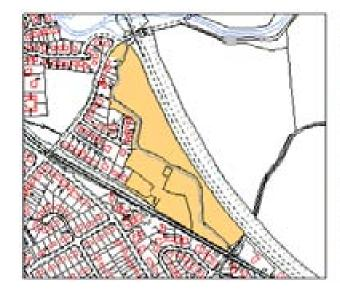
Tenure	Site ID		Address1	Address 2	Site area	Built	UVC	2015-2016	2016-2017	2017-2018	2018-2019	2019-2020	2020-2021	2021-2022	2022-2025	2025-2005	TOTAL	
Private					(hestanes)													
		HZS	Burraide	Clackmannan	4.36	0	0	0	0	10	31	30	0	0	0	0	71	
	249	H29	Helenstield	Clackmannan	5.53	0	0	0	0	0	15	15	15	10	0	0	55	
	958	HQT	North St./Main St	Cleckmannen	0.1	0	0	0	0	0	6	0	0	0	0	0	6	
Total					9.99		0	0	0	10	52	45	15	10		0	102	

CLACKMANNAN

В	UILT	UNDER CONSTRUCTION	2015/16	2016/17	2017/18	2018/19	2019/20	2020/21	2021/22	2022/25	2025/35	TOTAL
	0	0	0	0	10	52	45	15	10	0	0	132

Site name; Burnside

HLA Reference No.: **52** LDP Reference: H29







COPYRIGHT APPLICATION 07/00307/FULL

SETTLEMENT AREA NAME: CLACKMANNAN

Gross area to be built: 1.24(hectares)

Programming 2015 - 2035

SITES 52 AND 94 MERGED INTO ONE

Built	Under construction	2015/16	2016/17	2017/18	2018/19	2019/20	2020/21	2021/22	2022/25	2025/35	Total Remaining
0	0	0	0	10	31	30	0	0	0	0	71

Housing tenure: Housing Association ☐ Local authority ☐ Private developer ✓ Affordable homes requirement ✓ Unknown ☐ (Enter ✓)

Planning permission:

Reference No.	Date approved	Description	Windfall (Yes√/ No x)	Greenfield - G Brownfield - B
14/00024/PAN	3/3/2014	Notice only	X	G

Landowner / Developer Name:

Ambassador Residential Ltd. and Carronvale Homes in receivership per KPMG, KPMG 191 West George Street, Glasgow G2 2LJ liannefraser@kpmg.co.uk (0141) 226 5511 Fax: (0141) 204 1584

Site name; Helensfield

HLA Reference No.: **249** LDP Reference: H28







SETTLEMENT AREA NAME: CLACKMANNAN

Gross area to be built: 5.53 (hectares)

Programming 2015 - 2035

Built	Under construction	2015/16	2016/17	2017/18	2018/19	2019/20	2020/21	2021/22	2022/25	2025/35	Total Remaining
0	0	0	0	0	15	15	15	10	0	0	55

Housing tenure: Housing Association Local authority Private developer 🗸 Affordable homes requirement 🗸 Unknown 🗌

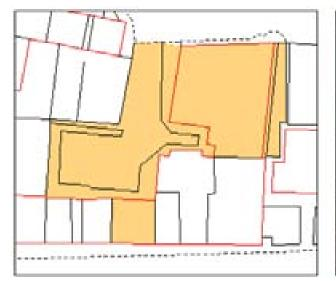
Planning permission:

Reference No.	Date approved	Description	Windfall (Yes√/ No x)	Greenfield - G Brownfield - B
			X	G
(12/00208/FULL)	Withdrawn 11/3/2013	Erection Of 9 No. Single Storey Houses With Associated Access Road, Footpaths And Woodland, (Phase 2)		
(12/00205/FULL)	Withdrawn 11/3/2013	Erection of 7 houses		

Landowner / Developer Name:

James Logan, Hillend Farm, Clackmannan FK10 3PU (L)

Site name; Main St. / North St.





HLA Reference No.: **151** LDP Reference: H27

SETTLEMENT AREA NAME: **CLACKMANNAN** Gross area to be built: **0.09** (hectares)

Programming 2015 - 2035

В	uilt	Under construction	2015/16	2016/17	2017/18	2018/19	2019/20	2020/21	2021/22	2022/25	2025/35	Total Remaining
	0	0	0	0	0	6	0	0	0	0	0	6

Housing tenure: Housing Association Local authority Private developer Affordable homes requirement Unknown

Planning permission:

Reference No.	Date approved	Description	Windfall (Yes√/ No x)	Greenfield - G Brownfield - B
			X	В

Landowner / Developer Name: Stirling Fibre
Kilsyth G65 9TS (D)

HLA SCHEDULE OF SITES - Coalsnaughton

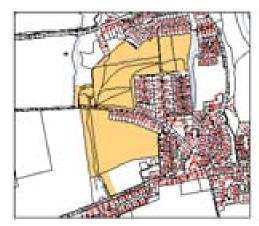
Tenure	Site ID		Address1	Address 2	Site area	Owite	UMC	2015-2016	2016-2017	2017-2010	2010-2019	2019-2020	2020-2021	2021-2022	2022-2025	2025-2005	TOTAL	
Private					(heptares)													
	102	1444	Coalsnaughton north	Coals'n	9.84	0	0	-0	0	20	20	30	30	30	110	0	240	
	150	H46	The Glen	Coals'n	2.5	50	0	24	6	0	0	0	0	0	0	0	30	
					12.34	58	0	24	6.	210	20	30	3:0	30	110	9	270	

COALSNAUGHTON

BUILT	UNDER CONSTRUCTION	2015/16	2016/17	2017/18	2018/19	2019/20	2020/21	2021/22	2022/25	2025/35	TOTAL
58	0	24	6	20	20	30	30	30	110	0	270

Site name; Coalsnaughton North

HLA Reference No.: **132** LDP Reference: H45







SETTLEMENT AREA NAME: COALSNAUGHTON

MASTERPLAN COPYRIGHT APPLICATION 05/00106/OUT Gross area to be built: 9.84 (hectares)

Programming 2015 - 2035

В	uilt	Under construction	2015/16	2016/17	2017/18	2018/19	2019/20	2020/21	2021/22	2022/25	2025/35	Total Remaining
	0	0	0	0	20	20	30	30	30	110	0	240

Housing tenure: Housing Association Local authority Private developer 🗸 Affordable homes requirement 🗸 Unknown 🗌

Planning permission:

Reference No.	Date approved	Description	Windfall (Yes√/ No x)	Greenfield - G Brownfield - B
			X	G
05/00168/FULL	01/09/2009 - withdrawn	Erection Of 240 Houses With		
05/00106/OUT	24/11/2011	Development Of Land For Residential Purposes, With Associated Access Roads, Open Space, Recreational Facilities And Landscaping		

Landowner / Developer Name: Williamson / MTS Residential Ltd.

Airdrie ML6 per HG Planning, Glasgow G3 6EQ (D)

Site name; **The Glen**HLA Reference No.: **150**LDP Reference: H46







Copyright Application 13/0016/FULL SETTLEMENT AREA NAME: **COALSNAUGHTON** Gross area to be built: **2.50** (hectares)

Programming 2015 - 2035

Built	Under construction	2015/16	2016/17	2017/18	2018/19	2019/20	2020/21	2021/22	2022/25	2025/35	Total Remaining
58	0	24	6	0	0	0	0	0	0	0	30

Page 4	11 c	of 7	8
--------	------	------	---

Housing tenure:	Housing Association	Local authority	Private developer <a>	Affordable homes requirement	✓	Unknown 🗌
-----------------	---------------------	-----------------	---------------------------	------------------------------	----------	-----------

Planning permission:

Reference No.	Date approved	Description	Windfall (Yes√/ No x)	Greenfield - G Brownfield - B
			X	G
11/00247/FULL	8/11/2011	Change Of House Type		
10/00229/FULL	13/10/2010	Erection of 4 No Semi-Detached Houses, Plots Nos 1A, 1B, 8A, 8B (Amendment to Planning Permission 06/00386/FULL)		
06/00386/FULL		Erection Of 34 + 18 Semi Detached Houses with		
13/0016/FULL	11/4/2013	28 homes amendment to 06/00386/fFULL		

Landowner / Developer Name: Hadden Construction Ltd. (D)

HLA SCHEDULE OF SITES - Devon Village

Tenure	Site ID		Address1	Address 2	Site acea	Built	UrC	2015-2016	2006-2017	2017-2018	2018-2019	2019-2020	2020-2021	2021-2022	2022-2025	2025-2005	TOTAL
Private					(hest-ices)												
	125	H29	Otteck3 autidia	Devon Village	2.86	10	2	2	Q	0	0	0	0	0	-0	0	14
	231	HD0	Blackfaulds steading	Devon Village	0.64	0	0	0	6	5	0	0	0	0	0	0	11
Total					0.5	10	2	8	6	5	0	0	0	0	0	0	25

DEVON VILLAGE

BUILT	UNDER CONSTRUCTION	2015/16	2016/17	2017/18	2018/19	2019/20	2020/21	2021/22	2022/25	2025/35	TOTAL
10	2	2	6	5	0	0	0	0	0	0	25

Site name; Blackfaulds

HLA Reference No.: **125** LDP Reference: H30



COPYRIGHT APPLICATION 04/00310/FULL

SETTLEMENT AREA NAME: **DEVON VILLAGE**

Gross area to be built: 2.86 (hectares)

Programming 2015 - 2035

В	uilt	Under construction	2015/16	2016/17	2017/18	2018/19	2019/20	2020/21	2021/22	2022/25	2025/35	Total Remaining
	10	2	2	0	0	0	0	0	0	0	0	14

Housing tenure: Housing Association ☐ Local authority ☐ Private developer ✓ Affordable homes requirement ☐ Unknown ☐

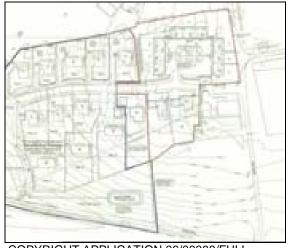
Planning permission:

Reference No.	Date approved	Description	Windfall (Yes√/ No x)	Greenfield - G Brownfield - B
			X	G
04/00310/FULL	13/4/2005	Erection Of 27 No. Houses With Associated Roads, Footpaths And Landscaping		

Landowner / Developer Name: Marshall Construction Ltd., The Whins, Alloa (D)

Site name; Blackfaulds Steading





HLA Reference No.: 231

H31

LDP Reference:

COPYRIGHT APPLICATION 06/00388/FULL

SETTLEMENT AREA NAME: DEVON VILLAGE

Gross area to be built: 0.64 (hectares)

Programming 2015 - 2035

Built	Under construction	2015/16	2016/17	2017/18	2018/19	2019/20	2020/21	2021/22	2022/25	2025/35	Total Remaining
0	0	0	6	5	0	0	0	0	0	0	11

Local authority Private developer <a> **Housing tenure:** Housing Association Affordable homes requirement Unknown

Planning permission:

Reference No.	Date approved	Description	Windfall (Yes√/ No x)	Greenfield - G Brownfield - B
			X	В
06/00388/FULL	01/03/2007	REDEVELOPMENT OF FARM STEADING TO ERECT 2 DETACHED AND 9 TERRACED HOUSES WITH		

Landowner / Developer Name:

Marshall Construction, The Whins, Alloa

(D)

HLA SCHEDULE OF SITES - Dollar area including Lover's Loan

Tenune	Site ID		Address1	Address 2	Site area	Built	UMC	2015-2016	2016-2017	2017-2018	21018-2019	2019-2020	2020/2021	2021-2022	2022/2025	2025-2005	TOTAL	
Private					(Neotanes)													
	239	1446	Love's Loan	Dollar	0.17	7	15	15	0	0	0	0	0	0	0	0	22	
	226	H50	Sotsgirth	Dotar	5.71	0	0	0	0	0	12	13	0	0	0	0	25	
		1446	Town Expansion	Dotar	33.07	0	0	0	0	0	0	0	20	20	150	160	350	
Total					38.95	7	16	15	0	0	12	13	.20	20	150	160	397	

DOLLAR

	BUILT	UNDER CONSTRUCTION	2015/16	2016/17	2017/18	2018/19	2019/20	2020/21	2021/22	2022/25	2025/35	TOTAL
Γ	7	15	15	0	0	12	13	20	20	150	160	397

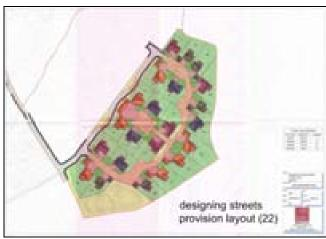
Site name; Lover's Loan

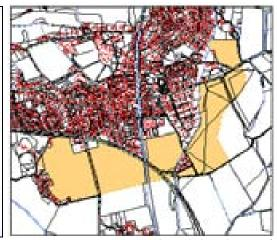
Reference No.: 239

NEW BUILD IS COMPLETED

LDP Reference:H47 (PART ONLY)

HLA







COPYRIGHT APPLICATION 12/00217/MSC

Lover's loan is part of the Dollar town expansion area

Maps: © Crown copyright and database right 2015. All rights reserved. Ordnance Survey Licence number 100020783. © Getmapping

SETTLEMENT AREA NAME: DOLLAR

Gross area to be built: 0.17 (hectares)

Programming 2015 - 2035 (Lover's Loan)

Built	Under construction	2015/16	2016/17	2017/18	2018/19	2019/20	2020/21	2021/22	2022/25	2025/35	Total Remaining
7	15	15	0	0	0	0	0	0	0	0	15
Housing	tenure: H	nusina Associa	tion Loca	Lauthority	Private deve	eloner 🗸	Affordable bo	mes requiren	nent 🗆	l Inknown	,

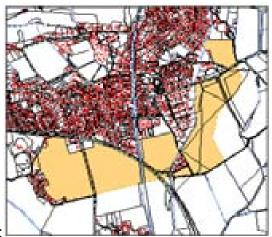
Planning permission:

Reference No.	Date approved	Description	Windfall (Yes√/ No x)	Greenfield - G Brownfield - B
13/00136/MSC	4/9/2013	DISCHARGE A CONDITION 1 V1 OF 07/00460/OUT	X	G
12/00119/PPP	30/08/2012	22 homes etc.	X	G
12/00118/MSC	19/9/2012	20 HOMES SHOWN		
12/00217/MSC	18/12/2012	22 HOMES		

Landowner / Developer Name: Mactaggart and Mickel Homes Ltd., Glasgow G2 8JB (D) Site name; **Dollar town expansion**

Gross area to be built 33.07 (hectares) HLA Reference: 239

LDP reference: H47





Reference:

Programming 2015 - 2035 (town expansion)

Built	Under construction	2015/16	2016/17	2017/18	2018/19	2019/20	2020/21	2021/22	2022/25	2025/35	Total Remaining
0	0	0	0	0	0	0	20	20	50	260	350

Housing tenure: Housing Association Local authority Landowner / Developer Name: various / unknown

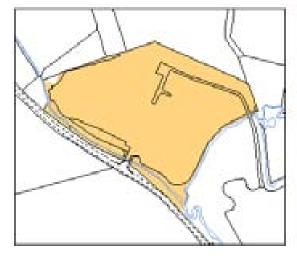
Private developer <

Affordable homes requirement 🗸

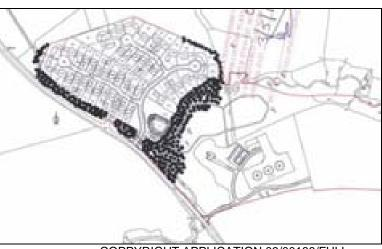
Unknown

Site name; Solsgirth

HLA Reference No.: **228** LDP Reference: H51







SETTLEMENT AREA NAME: DOLLAR

Gross area to be built: (hectares)

COPPYRIGHT APPLICATION 09/00188/FULL

Programming 2015 - 2035

Built	Under construction	2015/16	2016/17	2017/18	2018/19	2019/20	2020/21	2021/22	2022/25	2025/35	Total Remaining
0	0	0	0	0	12	13	0	0	0	0	25

Housing tenure: Housing Association ☐ Local authority ☐ Private developer ✓ Affordable homes requirement ☐ Unknown ☐

Planning permission:

Reference No.	Date approved	Description	Windfall (Yes√/ No x)	Greenfield - G Brownfield - B
14/00033/PAN	28/2/2014	Renewal of planning permission 09/00188/FULL	X	В
09/00188/FULL	03/05/2011	Reclamation Of Former Mine Site For The Erection Of 45 Houses with Associated Roads And Footpaths, Helipad And Hangar, Cafe and Museum With A House for Management Accommodation And Access Road	X	В

Landowner / Developer Name:

DMHBL Chartered Surveyors (L)

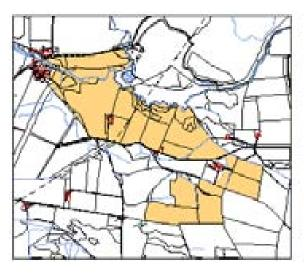
HLA SCHEDULE OF SITES - Forestmill

Tenuce	Site ID		Address1	Address 2	Site area	Built	U/C	2015-2016	2016-2017	2017-2018	2018-2019	2019-2020	2020-2021	2021-2022	2022-2025	2025-2035	TOTAL
Private																	
	252	H50	Forestmill	Forestmill	104.92	0	0	0	8	50	50	50	50	50	150	842	1250

FORESTMILL

BUILT	UNDER CONSTRUCTION	2015/16	2016/17	2017/18	2018/19	2019/20	2020/21	2021/22	2022/25	2025/35	TOTAL
0	0	0	8	50	50	50	50	50	150	842	1250

Site name; Forestmill new village







HLA Reference No.: 252

H50

LDP Reference:

SETTLEMENT AREA NAME: FORESTMILL

Gross area to be built:104.92 (hectares)

Programming 2015 - 2035

Built	Under construction	2015/16	2016/17	2017/18	2018/19	2019/20	2020/21	2021/22	2022/25	2025/35	Total Remaining
0	0	0	8	50	50	50	50	50	150	842	1250

Page	49	of	78

Housing tenure:	Housing Association	Local authority	Private developer ✓	Affordable homes requirement	\checkmark	Unknown
-----------------	---------------------	-----------------	---------------------	------------------------------	--------------	---------

Planning permission:

Reference No.	Date approved	Description	Windfall (Yes√/ No x)	Greenfield - G Brownfield - B
			X	G
06/00283/OUT	01/07/2011	Development of a Village, Comprising Houses, School, Business Units, Shops, Hotel, Golf Course, Leisure and Community Facilities with Associated Roads, Footpaths, Other Infrastructure, Open Space and Landscaping		

Landowner / Developer Name:

Hermiston Securities Ltd. per Farningham McCreadie, Edinburgh EH3 7RA **(D)**

HLA SCHEDULE OF SITES - Menstrie

Tenure	Site ID		Addressi	Address 2	Site area	Built	WC	2014-2015	2015-2016	2016-2017	2017-2018	2018-2019	2019-2020	2020-2021	2021-2028	2026-2004	TOTAL
Private	Private																
	240	H00	Middetonkerpe	Mercatale	9.53	0	0	0	25	25	25	25	0	0	0	0	100
	238	H34	OoM/Road	Merutrie	0.24	0	0	0	5	0	0	0	0	0	0	0	5
	258	H05	Menstrie Mains steading	Menstrie	0.6	0	0	0	0	0	0	0	- 8	0	0	0	8
Total					90.37	0	0	0	3:0	26	2%	2%		0	0		#13

MENSTRIE

BUIL	T UNDER CONSTRUCTION	2015/16	2016/17	2017/18	2018/19	2019/20	2020/21	2021/22	2022/25	2025/35	TOTAL
0	0	0	30	25	25	25	8	0	0	0	113

Site name; Middletonkerse

HLA Reference No.: **248** LDP Reference: H34



SETTLEMENT AREA NAME: **MENSTRIE** Gross area to be built: **9.53** (hectares)

Page 51 of 78

Programming 2015 - 2035

Built	Under construction	2015/16	2016/17	2017/18	2018/19	2019/20	2020/21	2021/22	2022/25	2025/35	Total Remaining
0	0	0	0	0	25	25	25	25	0	0	100

Housing tenure: Housing Association ☐ Local authority ☐ Private developer ✓ Affordable homes requirement ✓ Unknown ☐

Planning permission:

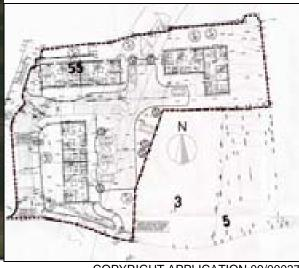
Reference No.	Date approved	Description	Windfall (Yes√/ No x)	Greenfield - G Brownfield - B
			X	G
12/00178/PAN		Residential Development And Associated Access Arrangements, Open Space, Landscaping And Infrastructure Works		
13/00080/FULL		84 HOMES		

Landowner / Developer Name: Avant Homes, Stirling FK9 4TT (D) Site name; Ochil Road

HLA Reference No.: **238** LDP Reference: H35







COPYRIGHT APPLICATION 09/00037/FULL

SETTLEMENT AREA NAME: MENSTRIE

Gross area to be built: 0.24 (hectares)

Programming 2015 - 2035

Built	Under construction	2015/16	2016/17	2017/18	2018/19	2019/20	2020/21	2021/22	2022/25	2025/35	Total Remaining
0	0	0	5	0	0	0	0	0	0	0	5

Housing tenure: Housing Association ☐ Local authority ☐ Private developer ✓ Affordable homes requirement ☐ Unknown ☐

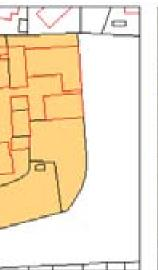
Planning permission:

Reference No.	Date approved	Description	Windfall (Yes√/ No x)	Greenfield - G Brownfield - B
			✓	G
09/00037/FULL	16/04/2009	Erection of 6 No. Houses		

Landowner / Developer Name:

W McLaren and Sons, Jerah (L)

Site name; Menstrie Mains Steading





LDP Reference: H36

HLA Reference No.: 258

SETTLEMENT AREA NAME: MENSTRIE

Gross area to be built: **0.60** (hectares)

Programming 2015 - 2035

Built	Under construction	2015/16	2016/17	2017/18	2018/19	2019/20	2020/21	2021/22	2022/25	2025/35	Total Remaining
0	0	0	0	0	0	0	8	0	0	0	8

Housing tenure: Housing Association ☐ Local authority ☐ Private developer ✓ Affordable homes requirement ✓ Unknown ☐

Planning permission:

Reference No.	Date approved	Description	Windfall (Yes√/ No x)	Greenfield - G Brownfield - B
			X	В

Landowner / Developer Name:

Mr A Muirhead, Menstrie Mains Farm FK (L)

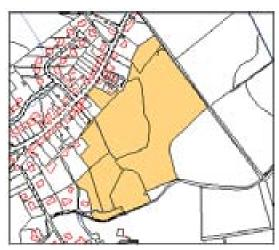
SCHEDULE OF SITES - Pool of Muckhart

Tenure	Site ID		AddressI	Address 2	Site area	Built	U/C	2004-2005	2015-2016	206-2017	2017-2018	2010-2019	2019-2020	2020-2021	2021-2026	2026-2004	TOTAL
Private																	
		H440	South and East Pool of Mu	ackhart	5.64	0	0	0	0	0	0	0	25	10	0	0	35
Total						0	0	0	0	0	5	0	25	10	0	0	35

POOL of MUCKHART

BUILT	UNDER CONSTRUCTION	2015/16	2016/17	2017/18	2018/19	2019/20	2020/21	2021/22	2022/25	2025/35	TOTAL
0	0	0	0	0	0	0	25	10	0	0	35

HLA Reference: LDP Reference: H49





SETTLEMENT AREA NAME: **Pool of Muckhart** Site name; **South of Pool of Muckhart** Gross area to be built: **6.64**(hectares)

Programming 2015 - 2035

Built	Under construction	2015/16	2016/17	2017/18	2018/19	2019/20	2020/21	2021/22	2022/25	2025/35	Total Remaining
0	0	0	0	0	0	0	25	10	0	0	35

Planning permission:

Page 55 of 78

Reference No.	Date approved	Description	Windfall (Yes√/ No x)	Greenfield - G Brownfield - B
			X	G

Landowner / Developer Name: Izat, Ballieleisk, Muckhart (L)

HLA SCHEDULE OF SITES - Sauchie

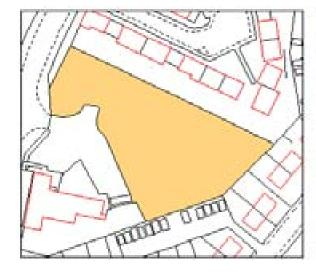
Tenure	Site ID		Address1	Address 2	Site area	Duite	WC	2015-2016	2016-2017	2017-2010	2010-2019	2010-2020	2020-2021	2021-2022	2022-2025	2025-2005	TOTAL
Local author	oritg																
	71	HIS	Main Street B	Sauchie	0.42	0	0	0	0	0	0	0	8	8	0	0	16
		1419	Sauchie Nursery School	Sauchie	0.26	0	0	0	0	0	0	0	10	0	0	0	10
Housing A.	recolation																
		107	Fairfield School	Sauchie	0.4	0	14	14	0	0	0	0	-0	0	0	0	14
	62	H21	Todd's yard	Sayohile	0.63	28	0	0	0	0	0	0	14	0	0	0	14
Private																	
	244	H08	Sauchie Vest	Sauchie	41.47	0	0	0	0	0	0	0	0	30	100	644	774
		H20	Former spout half	Sauchie	0.1	0	2	2	0	0	0	0	0	0	0	0	2
	227	H23	The Manse, Main St.	Sayohie	0.1	0	0	4	0	0	0	0	0	0	0	0	- 4
Total					43.38	28	16	20		0			32	33	100	644	834

SAUCHIE

BUILT	UNDER CONSTRUCTION	2015/16	2016/17	2017/18	2018/19	2019/20	2020/21	2021/22	2022/25	2025/35	TOTAL
28	16	20	0	0	0	0	32	38	100	644	834

Site name; Main Street B PROBLEM SITE

HLA Reference No.: **71** LDP Reference: H18







SETTLEMENT AREA NAME: SAUCHIE

Gross area to be built: **0.42** (hectares)

Programming 2015 - 2035

Built	Under construction	2015/16	2016/17	2017/18	2018/19	2019/20	2020/21	2021/22	2022/25	2025/35	Total Remaining
0	0	0	0	0	0	0	8	8	0	0	16

Housing tenure: Housing Association Local authority 🗸 Private developer 🗌 Affordable homes requirement 🗸 Unknown 🗌

Planning permission:

Reference No.	Date approved	Description	Windfall (Yes√/ No x)	Greenfield - G Brownfield - B
			X	В

Landowner / Developer Name: Clackmannanshire Council

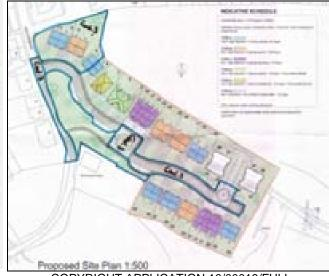
Communities and Regulatory Services, Kilncraigs,

Alloa FK10 1EB (L)

Site name; Todd's yard



HLA Reference No.: **62** LDP Reference: H21



COPYRIGHT APPLICATION 10/00019/FULL

SETTLEMENT AREA NAME: SAUCHIE

Gross area to be built: **0.63** (hectares)

Programming 2015 - 2035

Built	Under construction	2015/16	2016/17	2017/18	2018/19	2019/20	2020/21	2021/22	2022/25	2025/35	Total Remaining
28	0	0	0	0	0	0	14	0	0	0	14

Housing tenure: Housing Association ✓ Local authority ☐ Private developer ☐ Affordable homes requirement ☐ Unknown ☐

Planning permission:

Reference No.	Date approved	Description	Windfall (Yes√/ No x)	Greenfield - G Brownfield - B
			X	В
10/00019/FULL	18/03/2010	Erection Of 39 No. Houses With Associated Road, Footpaths, Drainage And Landscaping At Playing Pitch And Open Space and		

Landowner / Developer Name:

Ochil View Housing Association, Alloa FK10 1AB (D)

Page 58 of 78







The remainder of the former Todd's Yard is to be developed.

Site name; Sauchie West



HLA Reference No.: **244** LDP Reference: H16

SITE 148 MERGED WITH 244

SETTLEMENT AREA NAME: SAUCHIE

Gross area to be built: 41.47 (hectares)

Programming 2015 - 2035

Built	Under construction	2015/16	2016/17	2017/18	2018/19	2019/20	2020/21	2021/22	2022/25	2025/35	Total Remaining
0	0	0	0	0	0	0	0	30	100	644	774

Housing tenure: Housing Association ☐ Local authority ☐ Private developer ✓ Affordable homes requirement ✓ Unknown ☐

Planning permission:

Reference No.	Date approved	Description	Windfall (Yes√/ No x)	Greenfield - G Brownfield - B
10/00153/PPP		Land for housing etc	X	G

Landowner / Developer Name: Allan Water Developments Ltd.,

24b Kenilworth Road, Bridge of Allan FK9 4DU (L)

Site name; Sauchie Nursery School





HLA Reference: ----LDP Reference: H19

SETTLEMENT AREA NAME: SAUCHIE

Gross area to be built: 0.26(hectares)

Programming 2015 - 2035

	 	g _c .c										
Built Under construct			2015/16	2016/17	2017/18	2018/19	2019/20	2020/21	2021/22	2022/25	2025/35	Total
		construction										Remaining
	0	0	0	0	0	0	0	10	0	0	0	10

Housing tenure: Housing Association ☐ Local authority ✓ Private developer ☐ Affordable homes required ☐ Unknown ☐

Planning permission:

Reference No.	Date approved	Description	Windfall (Yes√/ No x)	Greenfield - G Brownfield - B

Landowner / Developer Name: Clackmannanshire Council

Communities and Regulatory Services, Kilncraigs,

Alloa FK10 1EB (L)

Site name; Former Scout Hall, Holton Square







HLA Reference: ----LDP Reference: H20

SETTLEMENT AREA NAME: Sauchie

Gross area to be built: **0.1** (hectares)

Programming 2015 - 2035

Built	Under construction	2015/16	2016/17	2017/18	2018/19	2019/20	2020/21	2021/22	2022/25	2025/35	Total Remaining
0	2	2	0	0	0	0	0	0	0	0	2

Housing tenure: Housing Association ☐ Local authority ☐ Private developer ✓ Affordable homes required ☐ Unknown ☐

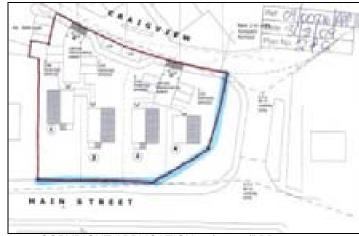
Planning permission:

Reference No.	Date approved	Description	Windfall (Yes√/ No x)	Greenfield - G Brownfield - B
13/00251/FULL	24/1/2014	Erection of 2 houses	X	В

Landowner / Developer Name: James McEwan, Alva FK12 5GG (D)

Site name; The Manse, Main St.





HLA Reference No.: **227** LDP Reference: H23

COPYRIGHT APPLICATION 09/00216/PPP

SETTLEMENT AREA NAME: SAUCHIE

Gross area to be built: 0.10 (hectares)

Programming 2015 - 2035

Built	Under construction	2015/16	2016/17	2017/18	2018/19	2019/20	2020/21	2021/22	2022/25	2025/35	Total Remaining
0	0	4	0	0	0	0	0	0	0	0	4

Housing tenure: Housing Association ☐ Local authority ☐ Private developer ✓ Affordable homes requirement ☐ Unknown ☐

Planning permission:

Reference No.	Date approved	Description	Windfall (Yes√/ No x)	Greenfield - G Brownfield - B
			✓	В
09/00216/PPP	19/10/2009	4 houses		
06/00308/FULL	21/12/2006	8 flats		

Landowner / Developer Name: Grattan and Hynds Ltd., Shotts, Lanarkshire ML7 4LP / Springfield Homes, Shotts ML7 4LP (D)

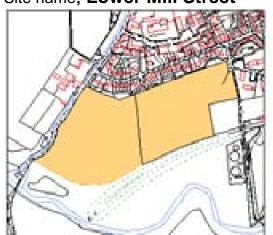
HLA SCHEDULE OF SITES - Tillicoultry

Tenuce	Site ID		Address1	Address 2	Site area	Built	U/C	2015-2016	2016-2017	2017-2018	2018-2019	2019-2020	2020-2021	2021-2022	2022-2025	2005-2005	TOTAL
.ocal Auth	onity																
fouring A	reociation																
		M06	Former community centre	Titlicoultry		0	5	10	11	0	0	0	0	0	0	0	21
Private																	
	146	H43	Lower Mill Street	Tillicoultry	7.35	0	0	24	24	24	0	2	0	0	0	0	74
	262		Handestoun Hotel	Tillicoultry	0.59	0	0	0	0	4	0	0	0	0	0	0	4
		1444	Upper Mill Street	Tillicoultry	1.09	0	0	0	0	0:	0	0	25	25	0	0	50
			Former centre Ann Street	Tillicoultry		0	0	5	0	0	0	0	0	0	0	0	- 6
Total					9.03		5	39	35	28	0	2	25	25	0	0	154

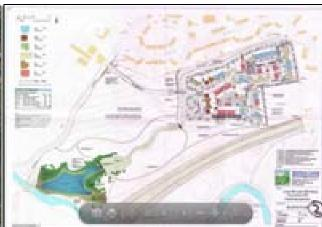
TILLICOULTRY

BUILT	UNDER CONSTRUCTION	2015/16	2016/17	2017/18	2018/19	2019/20	2020/21	2021/22	2022/25	2025/35	TOTAL
0	5	39	35	28	0	2	25	25	0	0	154

Site name; Lower Mill Street







COPYRIGHT HALLAM LAND MANAGEMENT APPLICATION 10/00036/MSC

HLA Reference No.: 146

H43

LDP Reference:

SETTLEMENT AREA NAME: TILLICOULTRY

Gross area to be built: **7.35** (hectares)

Programming 2015 - 2035

Built	Under construction	2015/16	2016/17	2017/18	2018/19	2019/20	2020/21	2021/22	2022/25	2025/35	Total Remaining
0	0	24	24	24	0	2	0	0	0	0	74

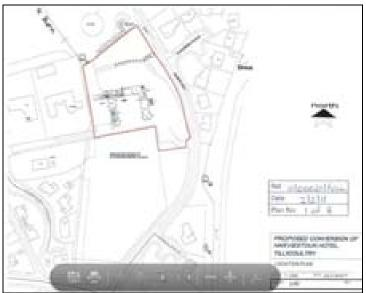
Housing tenure: Housing Association ☐ Local authority ☐ Private developer ✓ Affordable homes requirement ✓ Unknown ☐

Planning permission:

Reference No.	Date approved	Description	Windfall (Yes√/ No x)	Greenfield - G Brownfield - B
13/00135/FULL	24/1/2014	Discharge of a condition	X	G
10/00036/MSC	13/12/2010	Residential Development Of Land - Erection Of 74 No. Houses With Associated Roads, Footpaths, Landscaping And Surface Water Drainage (Incorporating Masterplan)		
12/00176/PAN		Removal of condition for affordable homes		
03/00174/OUT	17/03/2005	Residential development of land		

Landowner / Developer Name: Hallam Land Management, Bellshill, Glasgow ML4 3PB (D)

Site name; Harviestoun Hotel



Copyright Application

SETTLEMENT AREA NAME: Tillicoultry

Gross area to be built: **0.59** (hectares)

HLA Reference No.: 262

LDP Reference:

Programming 2015 - 2035

Built	Under	2015/16	2016/17	2017/18	2018/19	2019/20	2020/21	2021/22	2022/25	2025/35	Total
	construction										Remaining
0	0	0	0	4	0	0	0	0	0	0	4

Housing tenure: Housing Association Local authority Private developer 🗸 Affordable homes requirement Local authority Unknown

Planning permission:

Reference No.	Date approved	Description	Windfall (Yes√/ No x)	Greenfield - G Brownfield - B
11/00021/FULL	22/2/2013	Conversion to form 4 houses		

Landowner / Developer Name: Elizabeth MacIntyre, Harviestoun Hotel and Restaurant, Bard's Way, Tillicoultry (L)

Site name; Upper Mill Street







HLA Reference: ----

SETTLEMENT AREA NAME: Tillicoultry

Gross area to be built: **1.09** (hectares)

Programming 2015 - 2035

<u> </u>											
Built	Under construction	2015/16	2016/17	2017/18	2018/19	2019/20	2020/21	2021/22	2022/25	2025/35	Total Remaining
0	0	0	0	0	0	0	25	25	0	0	50

Housing tenure: Housing Association ☐ Local authority ☐ Private developer ✓ Affordable homes required ✓ Unknown ☐

Planning permission:

Reference No.	Date approved	Description	Windfall (Yes√/ No x)	Greenfield - G Brownfield - B
			X	В

Landowner / Developer Name: Unknown

Site name; Former Health Centre



HLA Reference: LDP Reference:

SETTLEMENT AREA NAME: Tillicoultry

Gross area to be built: **0.13**(hectares)

Programming 2015 - 2035

Built	Under construction	2015/16	2016/17	2017/18	2018/19	2019/20	2020/21	2021/22	2022/25	2025/35	Total Remaining
0	0	5	0	0	0	0	0	0	0	0	5

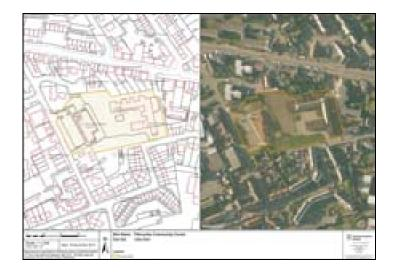
Housing tenure: Housing Association Local authority Private developer 🗸 Affordable homes required Unknown

Planning permission:

Reference No.	Date approved	Description	Windfall (Yes√/ No x)	Greenfield - G Brownfield - B
14/00066/FULL	8/05/2014	Conversion of studio to 5 dwellings	✓	В

Landowner / Developer Name: Mr and Mrs James, 10 Walker Terrace Tillicoultry (Applicant)

Site name; Former Community Centre



HLA Reference: LDP Reference: M06



SETTLEMENT AREA NAME: Tillicoultry

Gross area to be built: **0.60** (hectares)

Programming 2015 - 2035

Built	Under construction	2015/16	2016/17	2017/18	2018/19	2019/20	2020/21	2021/22	2022/25	2025/35	Total Remaining
0	5	10	11	0	0	0	0	0	0	0	21

Housing tenure: Housing Association ✓ Local authority ☐ Private developer ☐ Affordable homes required ✓ Unknown ☐

Planning permission:

Reference No.	Date approved	Description	Windfall (Yes√/ No x)	Greenfield - G Brownfield - B
			X	В

Landowner (L) / Developer Name (D): Clackmannanshire Council (L)

HLA SCHEDULE OF SITES - Tullibody

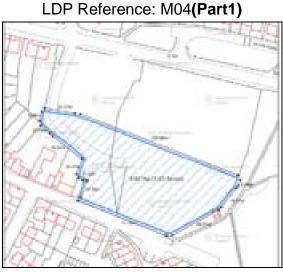
Tenuce	Site ID		Address1	Address 2	Site area	Built	U/C	2015-2016	2016-2017	2017-2018	2018-2019	2019-2020	2020-2021	2021-2022	2022-2025	2025-2036	TOTAL
Housing A	asociation																
	255	M04	Alloa Road (Delph Rd.)	Tullibody	0.61	0	27	27	0	0	0	0	8	0	0	0	27
	266	M04	Alloa Road (remaining)	Tulibody	1.8	0	0	0	30	10	- 0	0	0	0	0	0	40
Private				_													
	126	HQ4	Stirling Road(By-pass)	Tullibody	0.71	41	0	0	22	0	0	0	0	0	0	0	22
	243	HQ5	Baingle Brae	Tullibody	0.19	0	0	12	0	0	. 0	0	0	0	B	0	12
	237	H26	Lethan View	Tullbody	0.38	0	0	Ü	Ü	9	0	Ü	0	0	Ü	0	9
		H03	Ditch Farmsteading	Tullibody	1.07	0	0	0	5	5	-0	0	0	0	0	0	10
Total				_	4.56	41	27	39	57	24	0	0	9	0	0	0	120

TULLIBODY

BUILT	UNDER CONSTRUCTION	2015/16	2016/17	2017/18	2018/19	2019/20	2020/21	2021/22	2022/25	2025/35	TOTAL
41	27	39	57	24	0	0	9	0	0	0	120

Site name; Alloa Road (Delph Road part only)





HLA Reference No.: 255

Part site sold

(0.62h)

SETTLEMENT AREA NAME: TULLIBODY

Programming 2015 - 2035

Gross area to be built: 0.62 (hectares)

1 Togramming 2010 2000												
	Built	Under construction	2015/16	2016/17	2017/18	2018/19	2019/20	2020/21	2021/22	2022/25	2025/35	Total Remaining
	0	27	27	0	0	0	0	9	0	0	0	27

Housing tenure: Housing Association ✓ Local authority ☐ Private developer ☐ Affordable homes requirement ☐ Unknown ☐

Planning permission:

Reference No.	Date approved	Description	Windfall (Yes√/ No x)	Greenfield - G Brownfield - B
			X	В

Landowner / Developer Name: (1) Clackmannanshire Council, Development and Regulatory Services,
Kilncraigs, Greenside Street, Alloa FK10 1EB (L) (2) Kingdom Housing Association (blue hatching)

1 446 / 1 01 / 0	Page	71	of	78
------------------	------	----	----	----

Site name; Alloa Road (Part 2), Tullibody

HLA Reference No.: 255 LDP Reference: M04(Part 2)

SETTLEMENT AREA NAME:

TULLIBODY

Gross area to be built: **0.80** (hectares)

Programming 2015 - 2035

Built	Under construction	2015/16	2016/17	2017/18	2018/19	2019/20	2020/21	2021/22	2022/25	2025/35	Total Remaining
0	0	0	30	10	0	0	0	0	0	0	40

Housing tenure: Housing Association Local authority ✓ Private developer ☐ Affordable homes required ☐ Unknown

Planning permission:

Reference No.	Date approved	Description	Windfall (Yes√/ No x)	Greenfield - G Brownfield - B

Landowner (L) / Developer Name (D): Clackmannanshire Council, Kilncraigs, Greenside Street, Alloa FK10 1EB

Page 72 of 78





View from Delph Road looking north

Alloa Road frontage

Site name; **BY-PASS** (Stirling Road)

HLA Reference No.: **126** LDP Reference: H24







COPYRIGHT APPLICATION 06/00033/RES

SETTLEMENT AREA NAME: TULLIBODY

Gross area to be built: 2.23 (hectares)

Programming 2015 - 2035

	g _										
Built	Under construction	2015/16	2016/17	2017/18	2018/19	2019/20	2020/21	2021/22	2022/25	2025/35	Total
	Construction										Remaining
41	0	0	22	0	0	0	0	0	0	0	22

Housing tenure: Housing Association Local authority Private developer 🗹 Affordable homes requirement 🗹 Unknown 🗌

Planning permission:

Reference No.	Date approved	Description	Windfall (Yes√/ No x)	Greenfield - G Brownfield - B
			X	G
12/00028/FULL	27/03/2012	Change of House Types (Plots 3 and 4) - Amendment to Planning Permission 06/00033/RES		
06/00033/RES	27/04/2006	Erection Of 58 No. Flats And 40 No. Houses, With Associated Roads, Footpaths, Parking And Landscaping		

Landowner / Developer Name:

Ambassador Residential Ltd. and Carronvale Homes in receivership per KPMG, KPMG 191 West George Street, Glasgow G2 2LJ liannefraser@kpmg.co.uk (0141) 226 5511 Fax: (0141) 204 1584

Site name; Baingle Brae



HLA Reference No.: **243** LDP Reference: H25

SETTLEMENT AREA NAME: TULLIBODY

Gross area to be built: 0.19 (hectares)

Programming 2015 - 2035

Built	Under construction	2015/16	2016/17	2017/18	2018/19	2019/20	2020/21	2021/22	2022/25	2025/35	Total Remaining
0	0	12	0	0	0	0	0	0	0	0	12

Housing tenure: Housing Association ☐ Local authority ☐ Private developer ✓ Affordable homes requirement ☐ Unknown ☐

Planning permission:

Reference No.	Date approved	Description	Windfall (Yes√/ No x)	Greenfield - G Brownfield - B
			✓	В
07/00297/OUT	01/11/2007	Demolition Of Building And Residential Development Of Land		

Landowner / Developer Name:

Benhar Developments Ltd.

Stirling

FK8 2ND

(D)

Site name; Lethan View





COPYRIGHT APPLICATION 07/00429/FULL

HLA Reference No.: 237

H26

Gross area to be built: **0.38** (hectares)

SETTLEMENT AREA NAME: TULLIBODY

Programming 2015 - 2035

Built	Under construction	2015/16	2016/17	2017/18	2018/19	2019/20	2020/21	2021/22	2022/25	2025/35	Total Remaining
0	0	0	0	9	0	0	0	0	0	0	9

Housing tenure: Housing Association ☐ Local authority ☐ Private developer ✓ Affordable homes requirement ☐ Unknown ☐

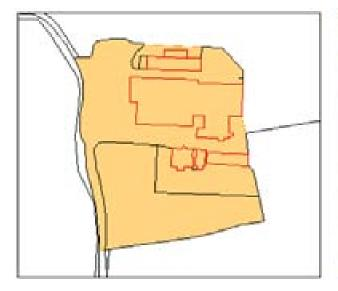
Planning permission:

Reference No.	Date approved	Description	Windfall (Yes√/ No x)	Greenfield - G Brownfield - B
			X	G
07/00429/FULL	13/09/2010	Demolition of farmhouse and steading and erection of 9 No. Houses with associated garages, landscaping and boundary treatment		

Landowner / Developer Name:

Marshall Homes Alloa FK10 3SA **(D)**

Site name; Ditch Farm Steading





HLA Reference: LDP Reference: H33

SETTLEMENT AREA NAME: Tullibody

Gross area to be built: **1.07**(hectares)

Programming 2015 - 2035

E	Built	Under construction	2015/16	2016/17	2017/18	2018/19	2019/20	2020/21	2021/22	2022/25	2025/35	Total Remaining
	0	0	0	5	5	0	0	0	0	0	0	10

Housing tenure: Housing Association ☐ Local authority ☐ Private developer ✓ Affordable homes required ☐ Unknown ☐

Planning permission:

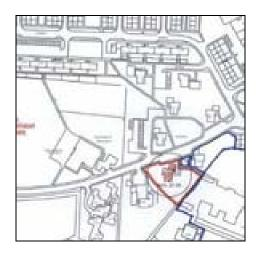
Reference No.	Date approved	Description	Windfall (Yes ✓/ No x)	Greenfield - G Brownfield - B
			X	

Landowner / Developer Name:

Clackmannanshire Council, Development and Regulatory Services, Kilncraigs, Greenside Street, Alloa FK10 1EB (L)

HLA Reference: -----

Site name; 21-39 The Orchard SCHEME ABANDONED



LDP Reference: 2014002

SETTLEMENT AREA NAME: Tullibody

Gross area to be built: ----(hectares)

Programming 2015 - 2035

Built	Under construction	2015/16	2016/17	2017/18	2018/19	2019/20	2020/21	2021/22	2022/25	2025/35	Total Remaining
0	0	0	0	0	0	16	0	0	0	0	16

Housing tenure: Housing Association Local authority 🗸 Private developer Local Affordable homes required Local authority

Planning permission:

Reference No. Date approved		Description	Windfall (Yes√/ No x)	Greenfield - G Brownfield - B		
13/00189/FULL	31/10/2013	Conversion from 8 maisonettes to 16 one-person flats	✓	В		

Landowner / Developer Name:

Clackmannanshire Council, Development and Regulatory Services, Kilncraigs, Greenside Street, Alloa FK10 1EB (L)

Page 78 of	of 78												
Site name	e;				HLA Reference: LDP Reference: Gross area to be built: (hectares)								
SETTLEN	MENT ARE	EA NAME:											
Program	ming 201	5 - 2035											
Built	Under construction	2015/16 on	2016/17	2017/18	2018/19	2019/20	2020/21	2021/22	2022/25	2025/35	Total Remaining		
Housing		Housing Associa	tion Loca	al authority	Private dev	eloper 🗌 A	ffordable hom	nes required	Uni	known 🗌			
	permissi		<u>. T</u>					14 11 67	(())				
Referenc	e No.	Date approved	1	Description				ndfall (Yesv	′/ No x)	Greenfield - G Brownfield - B			
Landown	ner (I.) / Da	eveloner Nam	e (D).										